St. Paul's Bay

Planning Control Applications

PC Number: PC 31/20

Proposal: To separate two sites (site M & N) as approved in PC 18/12 so

that they can be developed comprehensively (that is sites M & N to be developed independently (as per policy NWSP 11 of the

North West Local Plan).

Location: Site at (site M), Qawra Road, Qawra

Architect: Mr. Samuel Formosa

Applicant: Ms. Anne Claire Anastasi

Date of Endorsement: 21st October 2022

Drawing Numbers: PC 31/20/7A/47B.

Conditions:

1. All conditions (except for condition 1) imposed on Planning Control Application PC18/12, approved on the 12th September 2014, are still valid and applicable to this Planning Control Application.

- 2. Sites M and N can be planned and developed separately subject that each plot shall have the same design, style, proportions, materials and facade treatments that complement the facades.
- 3. Condition 1 in PC18/12 is no longer applicable to Sites M and N and shall be subject to the following:

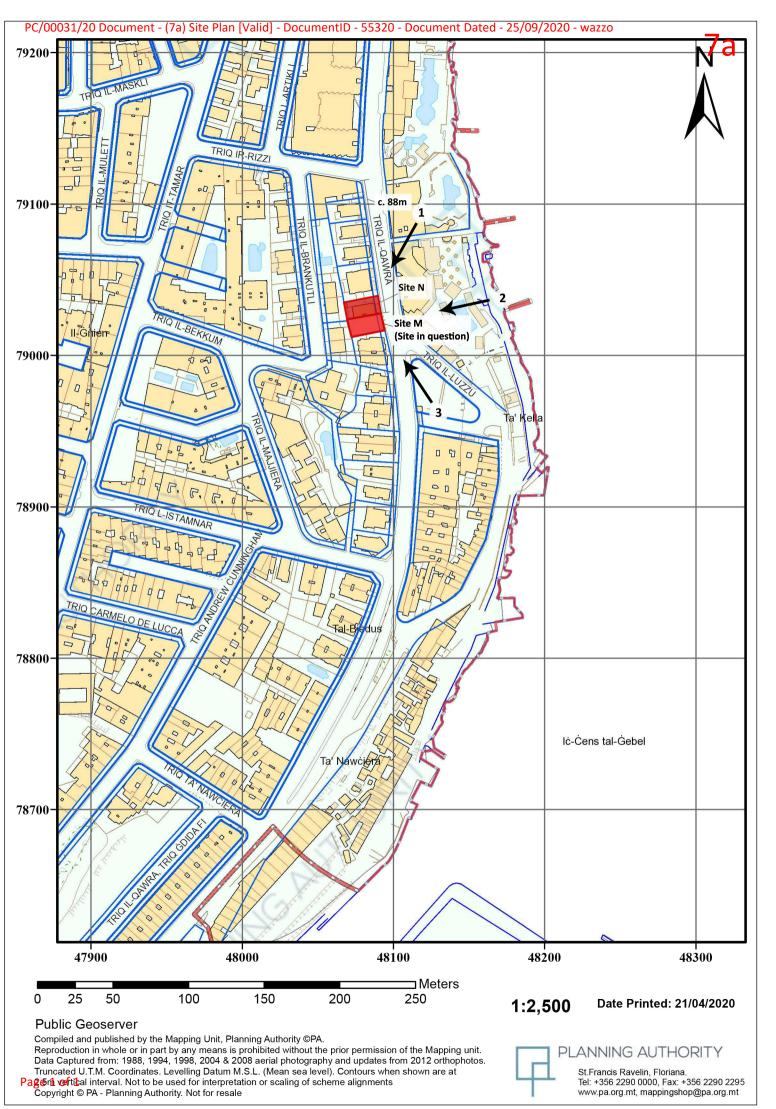
The site coverage (built footprint) of the sites subject to this planning control application as subdivided in the Table below should not exceed 50%. Changes to the boundaries of said portion subdivisions shall not be permissible.

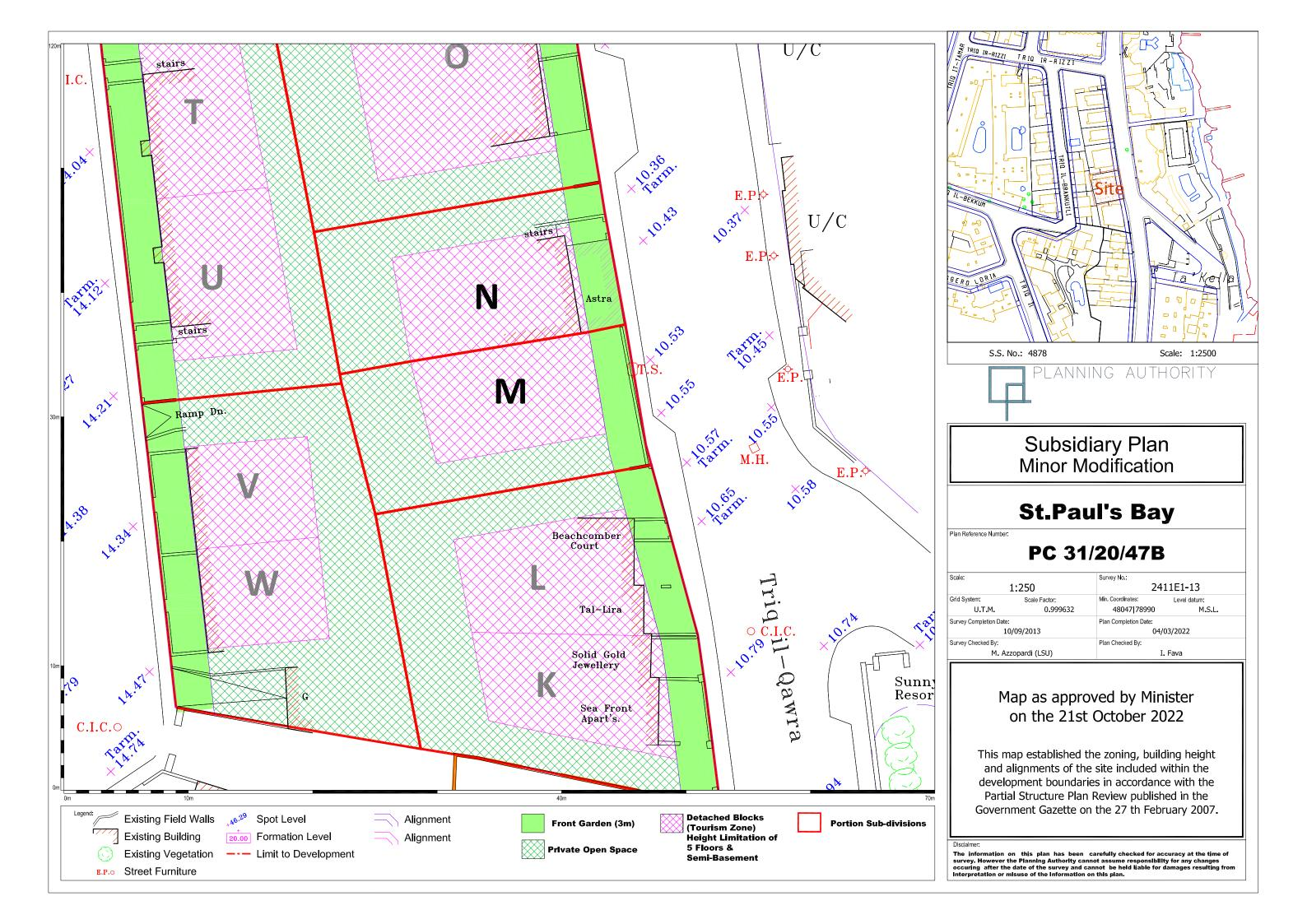
Portion	Site Area (sq m)
M	263
N	271

Table 1 - Portion sub-divisions

The building alignment shown on PC31/20/47B is indicative only and changes to the building alignment can be considered through the submission of a Development Planning Application without the need of a Planning Control Application, provided that the sanitary regulations particularly with regards to set backs and dimensions of the side curtilage and provisions of policy NWSP 11 are adhered to.

4. Zoning Application Fees are to be settled by applicants as per LN356/10 at the Development Planning Application (DPA) stage.





PC Number: PC 40/15

Proposal: Proposed building use, road alignment and height limitation

(Rationalisation Site).

Location: Site at Hawli, Triq Il-Girna, Bidnija, San Pawl Il-Bahar

Architect: Perit Joe Cassar

Applicant: Mr. Brian Gatt et al

Date of Endorsement: 4th December 2020

Drawing Numbers: PC 40/15/8/142B/140A/140B/140C

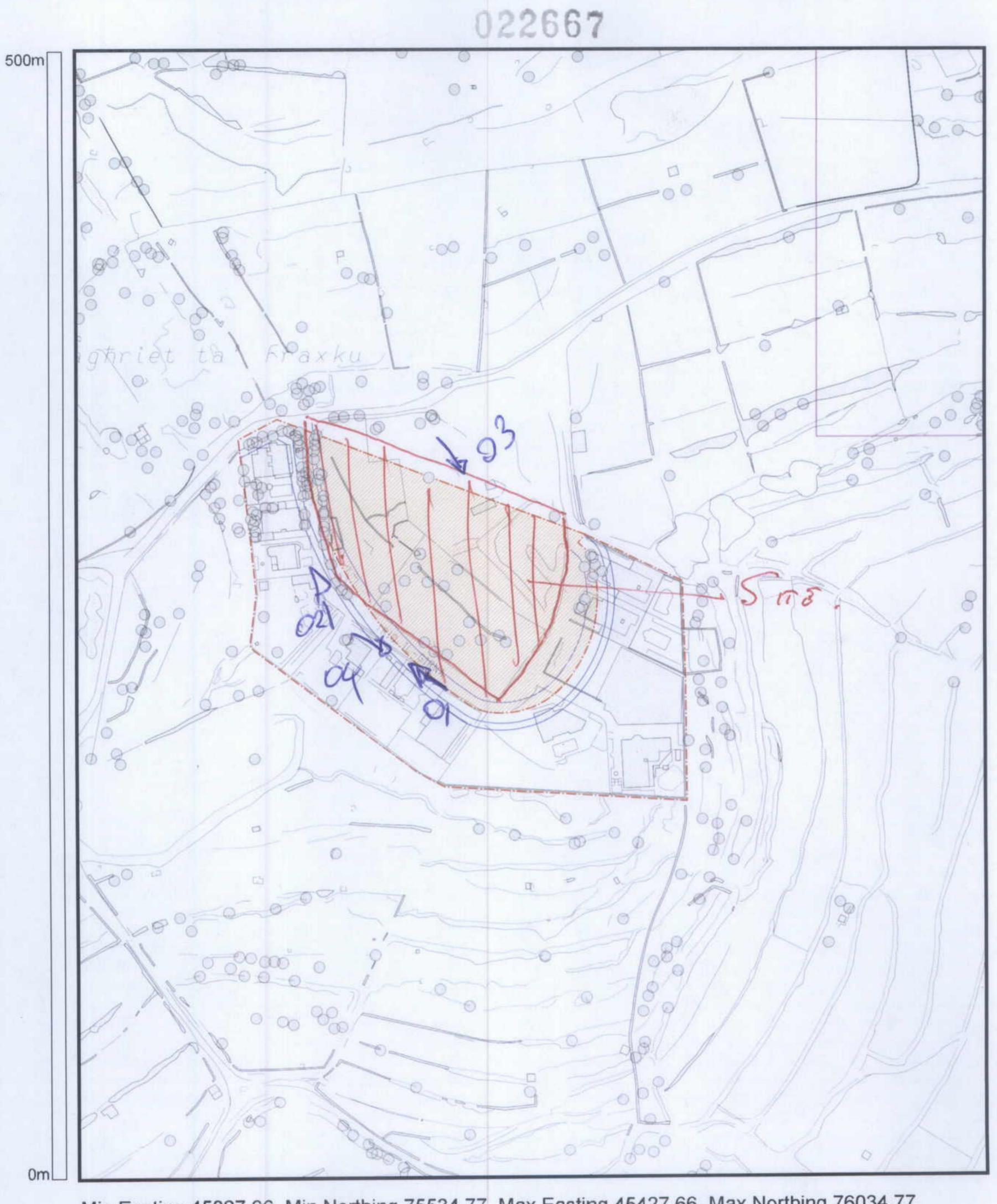
Conditions:

 Land is zoned for Residential Priority Area (semi/detached) following North West Local Plan Policy NWUS 4 and Development Control Design Policy, Guidance and Standards 2015 (DC15) Policies.

- 2. The building height limitation should not exceed an overall height of 8.5 metres from the highest street level as per DC 2015 Policy P 28.
- 3. No excavations or development shall be carried out within the cart-ruts protection zone and its buffer zone, both indicated on map PC 40/15/142B.
- 4. No works/storage during and after construction stage are to be conducted ODZ.
- 5. Roads/pavements should incorporate facilities whereby all services including electricity and telecommunications, are located underground without overhead wiring, poles, etc.
- 6. Measures are to be taken to ensure that, as much as possible, the development is not a source of light pollution towards the ODZ areas. Street lighting (if any) shall be installed only on the inner side of the road, and shall be low-key, downward-pointing, and of a full cut-off type. No luminarie globes, uplighters or high-level floodlighting are allowed.
- 7. Any necessary permits are to be sought from the ERA for the uprooting of trees.
- 8. A 1.2m boundary walls at edge of scheme located totally within the Development Zone excluding the cart-ruts protection zone and its buffer zone should be constructed in traditional random rubble (sejjiegħ), avoiding ashlar walls and walls faced/clad in rubble.
- 9. Site shall not be subject to Floor Area Ratio Planning considerations.
- 10. Detailed development proposals shall be subject to any legal third party access rights through or to the site.
- 11. PC Zoning Application Fees are to be settled by applicants as per LN356/10 at the

Development Planning Application (DPA) stage.

- 12. The first planning application for development located within segment A, shall include the vehicular access together with the public pedestrian footpath indicated on drawing PC 40/15/142B.
- 13. The residual plot identified in drawing PC40/15/142B shall be considered as an allowable deviation from the minimum allowable site area set in policy P28 in the Development Control Design Policy Guidance and Standards 2015.



Min Easting 45027.66, Min Northing 75534.77, Max Easting 45427.66, Max Northing 76034.77

MEPA - www.mepa.org.mt

St. Francis Ravelin
Floriana FRN 1230, Malta
PO Box 200, Marsa MRS 1000, Malta
Tel: +356 2290 0000 Fax: +356 22902295

Site Plan, Scale 1:2500 Printed on: Thursday, March 26, 2015

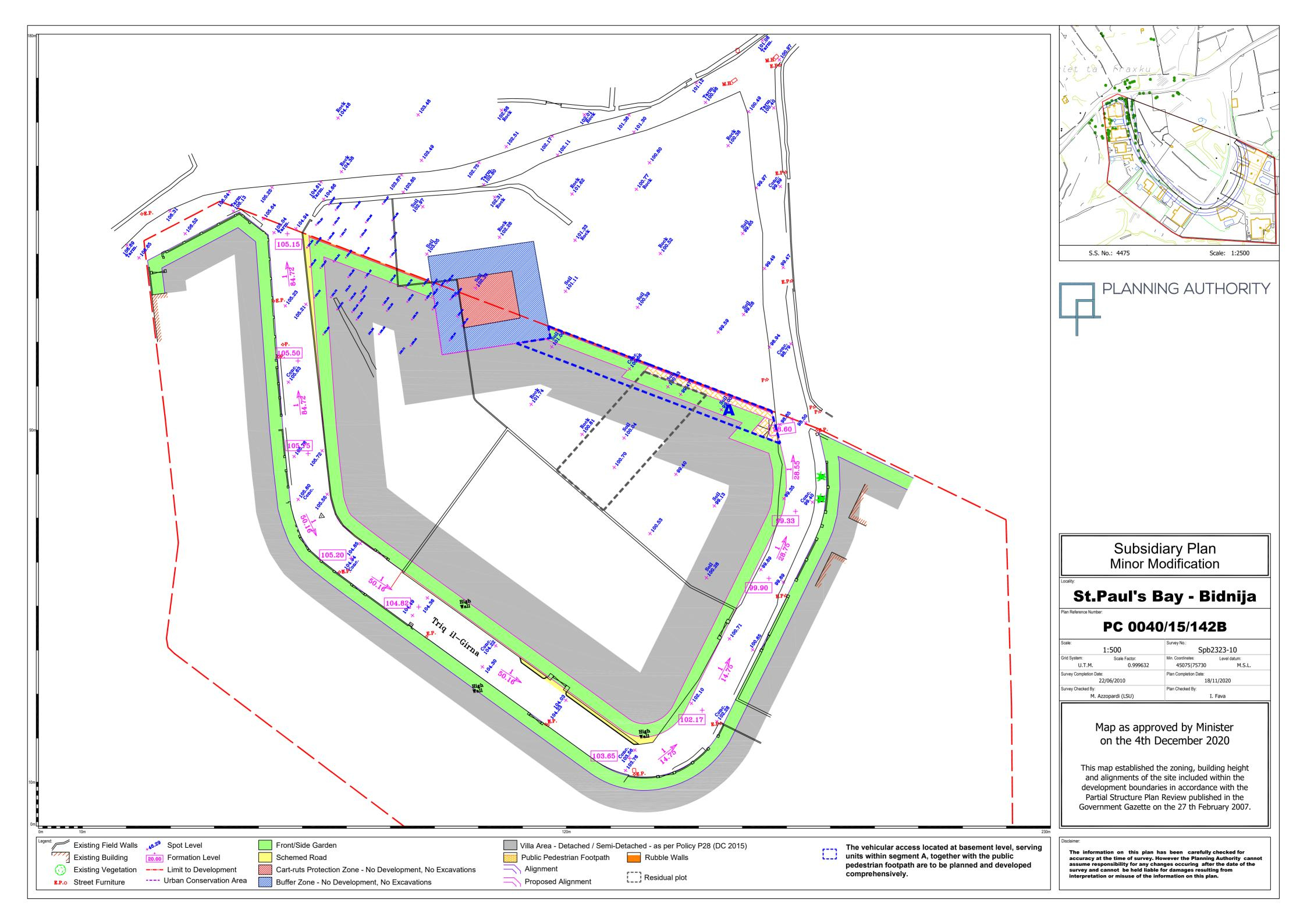
0m

Not to be used for interpretation or scaling of scheme alignments

Copyright © MEPA - Malta Environment & Planning Authority. Not for resale.



400m



PC Number: PC 0063/16

Proposal: To change existing zoning scheme of site D3 of NWSP 11 (also

subject to NWTO 5) from Villa/Bungalow area to 25m height

terraced development.

Location: Site at Triq il-Majjiera/Triq il-Bekkun/Triq l-Istamnar, Qawra

Architect: Mr. Colin Zammit A&CE

Applicant: Justin Zammit Tabona obo Durley Investment Ltd

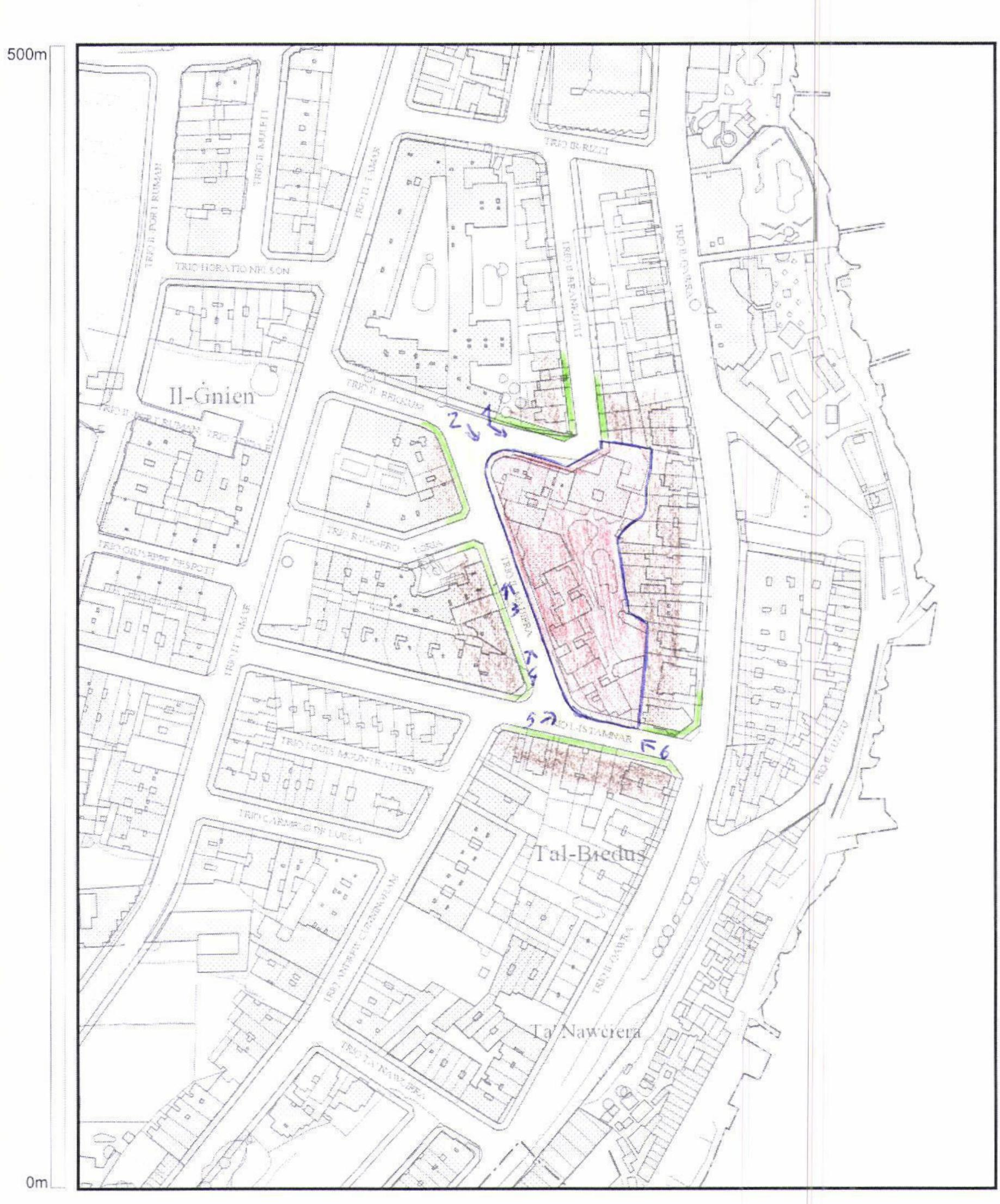
Date of Endorsement: 21st February 2018

Conditions:

Following EC meeting held 28th August 2017, PC 63/16/99B is recommended for approval subject to the following conditions;

- 1. The area shall be designated as a Tourism Zone in line Policy NWTO 5 of the North West Local Plan (2006), or any other subsequent amendment.
- 2. The overall height of buildings should not exceed 25 metres, which shall be interpreted in terms of the relevant provisions of the Development Control Design Policy, Guidance and Standards 2015.
- 3. The site coverage of each parcel of land indicated as A to F on the approved plan shall not exceed 50%.
- 4. A minimum site curtilage of not less than 3m for each parcel of land indicated as A to F on the approved plan shall be observed as set in the North West Local Plan (2006) Policy NWSP 11 or any other subsequent amendment.
- 5. The designated public open space as identified in Map PC 63/16/99B shall be made accessible to the public and shall only be used for landscaping purposes. The design of this public open spaces shall be included as part of the first development application submitted on site. The developers of these sites shall at their own expense construct, implement and maintain the public open spaces indicated on map PC 63/16/99B. Continuing protection and maintenance of such spaces will be secured by development control conditions.
- 6. 50% of the total designated public open space shall be made retained as soft landscaping.
- 7. Physical delineation between the public open space and the development shall be limited to the area fronting the building structures.
- 8. A traffic impact study for the whole site shall be included as part of first planning application development submitted within the PC site boundary.

- 9. Detailed development proposals shall be subject to any legal third party access rights through or to the site.
- 10. PC Zoning Application Fees are to be settled by applicants as per LN356/10 as amended by LN163/16 at the Development Planning Application (DPA) stage.



Min Easting 47827.37, Min Northing 78669.22, Max Easting 48227.37, Max Northing 79169.22

0m 400m

Planning Authority - www.pa.org.mt

St. Francis Ravelin Floriana FRN 1230, Malta

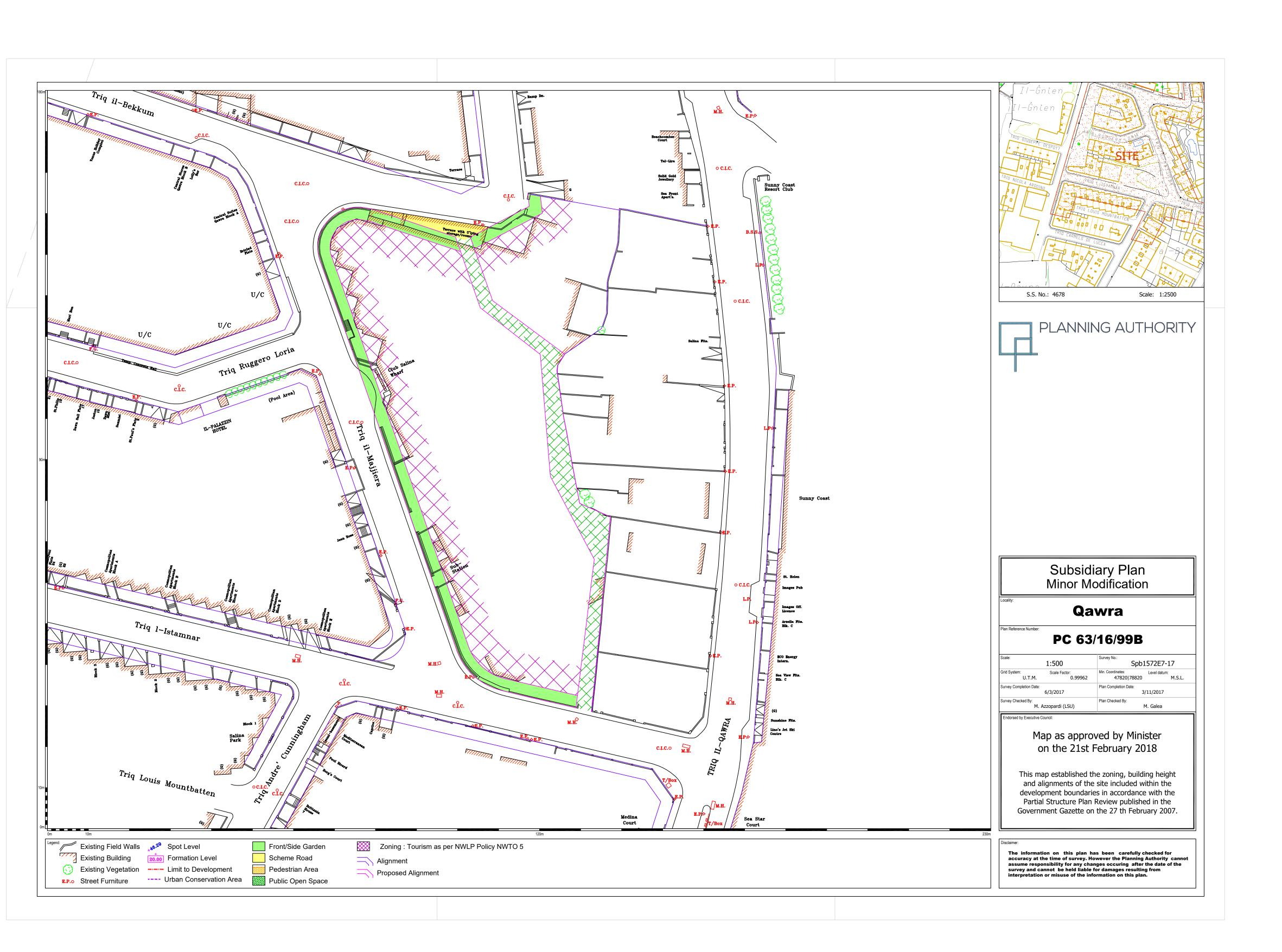
PO Box 200, Marsa MRS 1000, Malta

Tel: +356 2290 0000 Fax: +356 22902295

Site Plan, Scale 1:2500 Printed on: Thursday, May 26, 2016

Not to be used for interpretation or scaling of scheme alignments Copyright © PA - Planning Authority. Not for resale.





PC Number: PC 0018/16

Proposal: Subdivision of approved Blocks G,H,I and J by PC 57/09 to form

two separate blocks 'G and H' (Site 1) and 'I and J' (Site 2) and amending condition No 1 (To remove Planning and

Development of site comprehensively).

Location: Site at Ta' Kella, Trig Il-Qawra, St Paul's Bay.

Architect: Mr. Samuel Formosa A&CE

Applicant: Mr. Alfred Falzon et al

Date of Endorsement: 31st May 2017

Drawing Numbers: PC18/16/8/37B.

At EC meeting held on 5th December 2016, PA approved the subdivision of Blocks G,H,I J as indicated in Map PC 18/16/37B subject to the following conditions;

- 1. All conditions (except for condition 1) imposed on Planning Control Application PC57/09, approved on the 7th February 2014, are still valid and applicable to this Planning Control Application.
- 2. Condition 1 in PC57/09 is being amended as follows:

The site coverage (built footprint) of the sites subject to this planning control application as subdivided in the table below should not exceed 50%. The portion subdivisions indicated on Map PC 18/16/37B and designated G and H and I and J should be planned and developed comprehensively. Changes to the boundaries of the said portion subdivisions shall not be permissible. Refer to Table 1 below.

Portion	Site Area (sq m)
G, H	718
l, J	420

Table 1: Portion sub-divisions

The building alignment shown on PC 18/16/37B is indicative only and changes to the building alignment can be considered through the submission of a Development Planning Application without the need of a Planning Control Application, provided that the sanitary regulations particularly with regards to set backs and dimensions of the side curtilage and provisions of policy NWSP 11 are adhered to.



Min Easting 47899.87, Min Northing 78744.66, Max Easting 48299.87, Max Northing 79244.66

0m 400m

MEPA - www.mepa.org.mt

St. Francis Ravelin Floriana FRN 1230, Malta PO Box 200, Marsa MRS 1000, Malta Tel: +356 2290 0000 Fax: +356 22902295

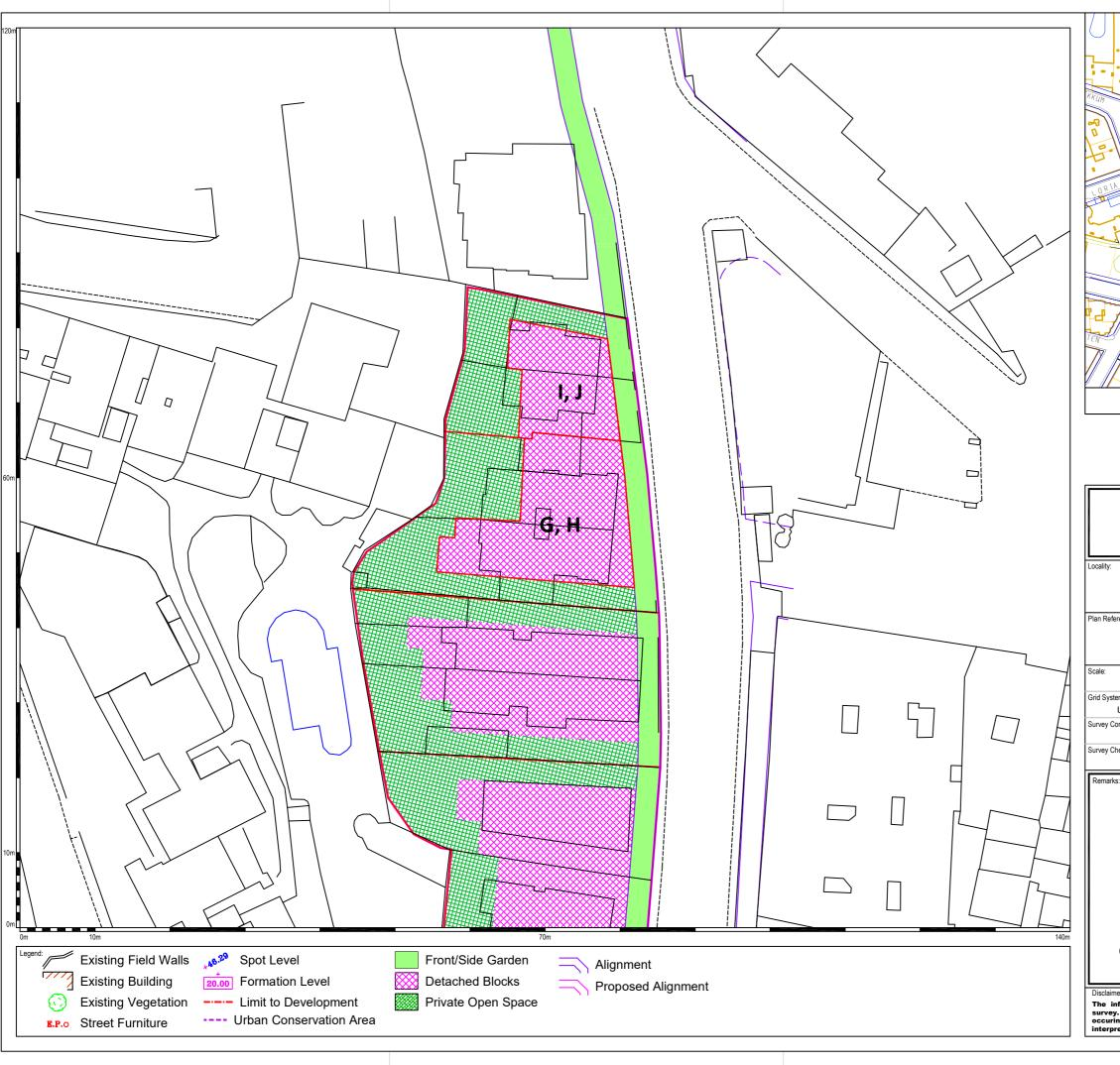
Site Plan, Scale 1:2500 Printed on: Friday, May 08, 2015

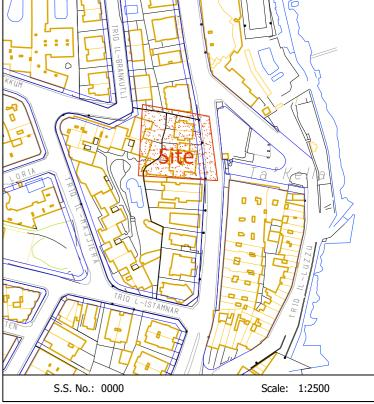
Not to be used for interpretation or scaling of scheme alignments

Copyright © MEPA - Malta Environment & Planning Authority. Not for resale.









Subsidiary Plan Minor Modification

PLANNING AUTHORITY

Qawra

Plan Reference Number:

PC 018/16/37B

Scale:		Survey No.:	
	1:500	Spb 2	411-10
Grid System:	Scale Factor:	Min. Coordinates:	Level datum:
U.T.M.	0.999632	48018 48907	M.S.L.
Survey Completion Date	e:	Plan Completion Date:	
	21/12/10	21/1	2/2016
Survey Checked By:		Plan Checked By:	
M. Azzopardi (LSU)		M.	Galea

Map as approved by Minister on the 31st May 2017

This map established the zoning, building height and alignments of the site included within the development boundaries in accordance with the Partial Structure Plan Review published in the Government Gazette on the 27 th February 2007.

The information on this plan has been carefully checked for accuracy at the time of survey. However the Planning Authority cannot assume responsibility for any changes occuring after the date of the survey and cannot be held liable for damages resulting from interpretation or misuse of the information on this plan.

PC Number: PC 0018/12

Proposal: Change in Zoning – Increase in height limitation and site coverage (as per

policy NWSP 11) of the North West Local Plan

Location: Ta' Kella, Triq il-Qawra, Qawra, St.Paul's Bay

Architect: Mr. Samuel Formosa

Applicant: Mr Ray Camilleri et al

Date of Endorsement: 12th September, 2014

Conditions

Drawing Numbers: PC18/12/3A, PC18/12/77B

1. The site coverage (built footprint) of the sites subject to this planning control application as subdivided in the Table below should not exceed 50% apart from Site S where the site coverage (built footprint) should not exceed 44%. Each portion subdivisions indicated on map PC18/12/77B and designated by letters K and L, M and N, O, P and Q, R, S, T and U, V and W should be planned and developed comprehensively. Changes to the boundaries of the said portion subdivisions are permissible through downsizing of the number of blocks. In such instance, a Development Planning Application limited to the persons of the blocks concerned (i.e. those that shall be adjoined together only) by the said downsizing would be necessary to be submitted. Refer to Table 1 below.

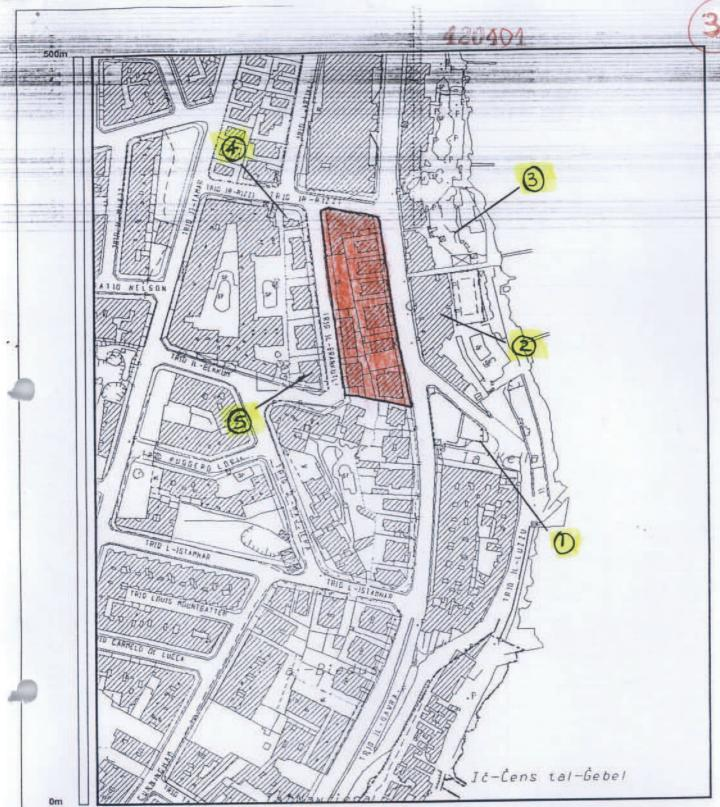
Portion	Site Area (sq m)
K/L	546
M/N	534
0	562
P/Q	693
R	357
S	459
T/U	482
V/W	483

Table 1: Portion sub-divisions

The building alignment shown on PC18/12/77B is indicative only and changes to the building alignment can be considered through the submission of a Development Planning Application without the need of a Planning Control Application, provided that the sanitary regulations particularly with regards to set backs and dimensions of the side curtilage and provisions of policy NWSP 11 are adhered to.

- 2. The building height limitation for the site is established at five floors plus underlying semi-basement, measured from Triq il-Qawra and shall be interpreted in line with policies NWUS 5 and NWSP 11 in the approved North West Local Plan 2006 and the prevalent conditions in the Policy and Design Guidance applicable at the time of determination of any development application.
- 3. The design of buildings on the development portions indicated under condition 1 needs to be of a high quality and where possible coordinated and coherent with the design of buildings on adjacent site/s within this scheme and outside as relevant.
- 4. A minimum site curtilage, indicated as "front garden" on the approved scheme PC18/12/77B, of not less than 3.0m should be left free of structures along the street frontages. A minimum private open space of not less than 6.0m should be left between the resulting building blocks. Exceptions to such structures shall be permitted whereby the provisions of the Policy and Design Guidance 2007 shall apply where appropriate.
- 5. Detailed development proposals shall be subject to third party access rights through or to the site.

6. Full payment of PC Zoning Application fees are to be paid as per LN356/10 (or as
amended) in the Development Planning Application (DPA) stage.



Min Easting = 47892.89, Min Northing = 78723.99, Max Easting = 48292.89, Max Northing = 79223.87

www.mepa.org.mt

0m

400m

MEPA

St. Francis Ravelin Floriana PO Box 200, Valletta. Malta Tel: +356 240976 Fax: +356 224846

Site Plan, Scale 1:2500 Printed on: Thursday, September 20, 2007 Not to be used for interpretation or scaling of scheme alignments

Copyright @ Malta. Not for resale.





PC Number: PC 0057/09

Proposal: Minor Modification (Change in Zoning) to the approved North West

Local Plan, 2006. Change of zoning - proposed 50% site coverage,

semi-basement, 5 floors plus penthouse.

Location: Triq il-Qawra, Qawra, St.Paul's Bay

Architect: Mr. Samuel Formosa

Applicant: Mr Alfred Falzon & Mr Perry Vella

Date of Endorsement: 7th February, 2014.

Conditions

The proposal on drawings 57/09/1C, PC57/09/73B, PC57/09/73C was Approved with the following conditions:

1. The site coverage (built footprint) of the sites subject to this planning control application as subdivided in the Table below should not exceed 50%. The portion subdivisions indicated on map PC57/09/73C and designated by letters A, B, C and D, E and F, and G and H and I and J should be planned and developed comprehensively. Changes to the boundaries of the said portion subdivisions are permissible through downsizing of the number of blocks. In such instance, a Development Planning Application limited to the persons of the blocks concerned (i.e. those that shall be adjoined together only) by the said downsizing would be necessary to be submitted. Refer to Table 1 below.

Portion	Site Area (sq m)
Α	393
В	535
C/D	838
E/F	825
G/H/I/J	1138

Table 1: Portion sub-divisions

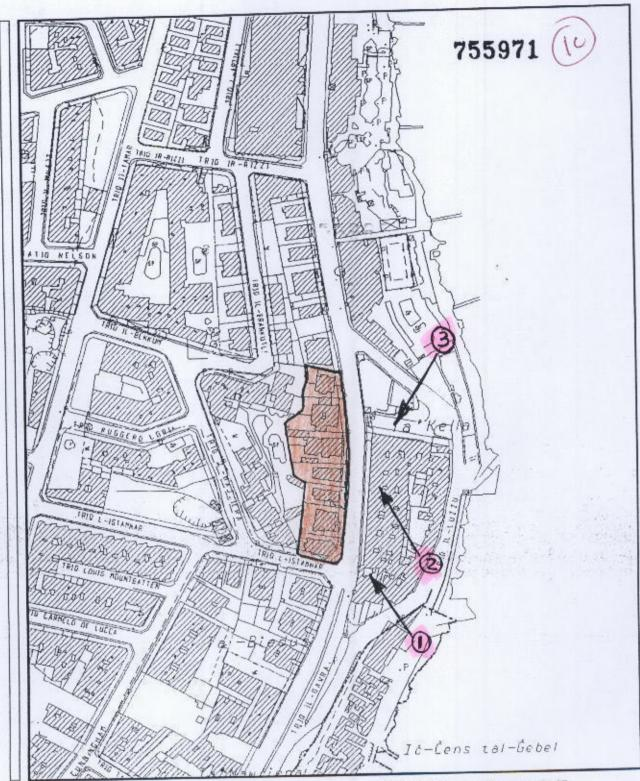
The building alignment shown on PC57/09/73C is indicative only and changes to the building alignment can be considered through the submission of a Development Planning Application without the need of a Planning Control Application, provided that the sanitary regulations particularly with regards to set backs and dimensions of the side curtilage and provisions of policy NWSP 11 are adhered to.

- 2. The building height limitation for the site is established at five floors plus underlying semi-basement, measured from Triq il-Qawra and shall be interpreted in line with policies NWUS 5 and NWSP 11 in the approved North West Local Plan 2006 and the prevalent conditions in the Policy and Design Guidance applicable at the time of determination of any development application.
- 3. The design of buildings on the development portions indicated under condition 1 needs to be of a high quality and coordinated and coherent with the design of buildings on adjacent site/s within this scheme and outside as relevant.
- 4. A minimum site curtilage, indicated as "front garden" on the approved scheme PC57/09/73C, of not less than 3.0m should be left free of structures along the

street frontages. A minimum private open space of not less than 6.0m should be left between the resulting building blocks. Exceptions to such structures shall be permitted whereby the provisions of Design Guidance 2007 shall apply where appropriate.

- 5. Detailed development proposals shall be subject to third party access rights through or to the site.
- 6. Prior to the issue of any development permission on any part of the site of this planning control application, the applicant of the development application must determine the need or otherwise of an electricity sub-station in consultation with Enemalta Corporation for that particular application only.
- 7. Full payment of PC Zoning Application fees are to be paid as per LN356/10 (or as amended) in the Development Planning Application (DPA) stage.

500m



0m

Min Easting = 47892.89, Min Northing = 78723.99, Max Easting = 48292.89, Max Northing = 79223.87

0m

MEPA

www.mepa.org.mt

St. Francis Ravelin Floriana PO Box 200, Valletta. Malta Tel: +356 240976 Fax: +356 224846

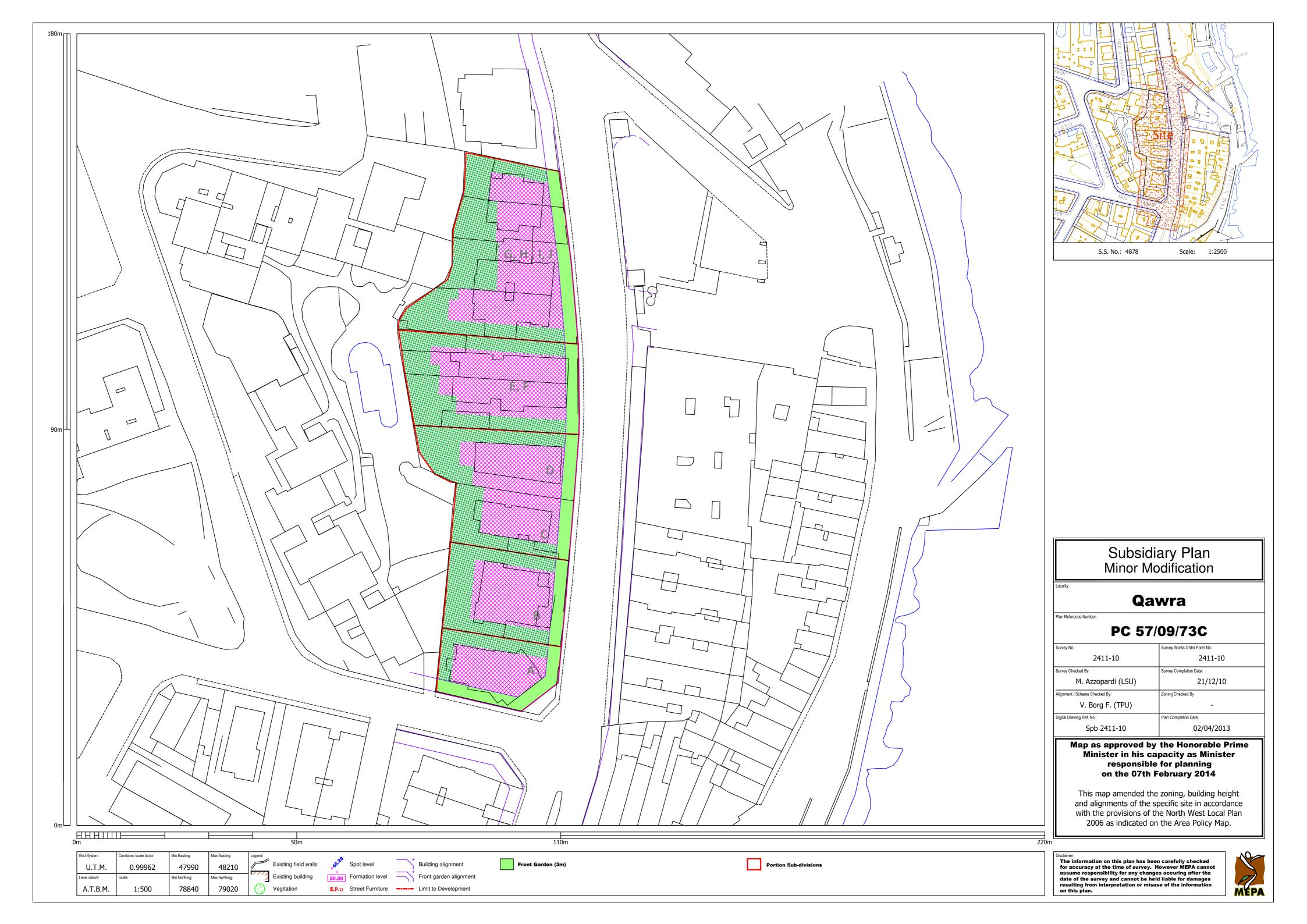
Site Plan, Scale 1:2500 Printed on: Thursday, September 20, 2007 Not to be used for interpretation or scaling of scheme alignments

Copyright @ Malta. Not for resale.



Printed on:24-Aug-2011 11:58 120 Doc Ref:PC00057/09 1c

DocStatus: Valid;



PC Number: PC 0004/10

Proposal: Minor Modification (Change in Zoning) to the approved

North West Local Plan, 2006. Change of zoning - proposed 50% site coverage, semi-basement, 5 floors plus

penthouse.

Location: Triq il-Qawra, Qawra, St.Paul's Bay

Architect: Perit Joseph Bondin

Applicant: Mr Noel Vella et al

Date of Endorsement: 11th July, 2011.

Approved Revised Conditions:

Drawing Numbers: PC 4/10/1A, PC4/10/155B (Spb1572e4-10A).

1. The site coverage (built footprint) of the sites subject to this planning control application as subdivided in the Table below should not exceed 50%. Each plot A, B, C and D is to be planned and developed comprehensively and development applications on a different plot configuration will not be approved.

Portion	Site Area (m²)	Owners
Α	1,614	Noelco. Ltd., Vella Estates Ltd., Perit Joseph
		Bondin, Mrs Nathalie Bondin.
В	2,160	Perit A. Fenech Vella, Mrs Maria Assunta
		Fenech Vella, Mr Peter Azzopardi, Mr
		Giuseppe Mifsud, Mrs Maria Assunta Mifsud.
С	1,715	Public Ownership
D	661	Family Gauci

The boundary walls subdividing the site into the four portions A, B, C and D should be low to allow visual permeability.

- 2. A site curtilage, indicated as "front garden" on the approved scheme PC4/10/155B (Spb1572e4-10A), of not less than 3.0m should be left free of structures along the street frontages, without prejudice to condition 7 in this decision notice.
- 3. The application of the Floor Area Ratio mechanism is not allowed.
- 4. Detailed development proposals shall be subject to third party access rights through or to the site.
- 5. The building height limitation for the site is established at five floors plus underlying semi-basement, measured from Triq il-Qala and shall be interpreted in line with policy NWUS 5 and NWSP 11 in the approved North West Local Plan 2006 and the prevalent conditions in the Policy and Design Guidance applicable at the time of determination of any development application.
- 6. An archaeological investigation by the Superintendence of Cultural Heritage shall be carried out at the land-owner's expense prior to the issue of a development permission to determine the exact nature of any feature of archaeological importance on the site of the development application. If the cultural heritage importance of any feature is confirmed, it shall be scheduled at an appropriate level and must be preserved within the 50% open area of the development. If the location of the archaeological feature falls within the footprint of the buildings, an application for amendments to the building alignment shown on the approved scheme PC4/10/155B (Spb1572e4-10A) must be submitted and approved prior to the issue of the full development permission.
- 7. The structures indicated as "existing rooms to be restored" on the approved scheme PC4/10/155B (Spb1572e4-10A) shall be retained and restored to the satisfaction of the Superintendence of Cultural Heritage and MEPA and put to active use in line with policy NWUS 3 in the approved North West Local Plan 2006. No extensions to the footprint or the height of these structures will be permitted.
- 8. Prior to the issue of any development permission on any part of the site of this planning control application, the applicant of the development application must submit a plan, agreed to by all the owners of the land subject of this planning control application, showing the location of a sub-station within the site so that an adequate electricity supply can be provided and a culvert measuring 0.8m wide by 0.75m deep should be indicated along the frontage of the development proposed

in the development application in order that any overhead lines may be substituted by underground cables.

9. Full payment of PC Zoning Application fees are to be paid as per LN187/07 in the Development Planning Application (DPA) stage.

799417 Cas

Min Easting = 47600.38, Min Northing = 78233.15, Max Easting = 48000.38, Max Northing = 78733.64

0m

400m

MEPA

www.mepa.org.mt

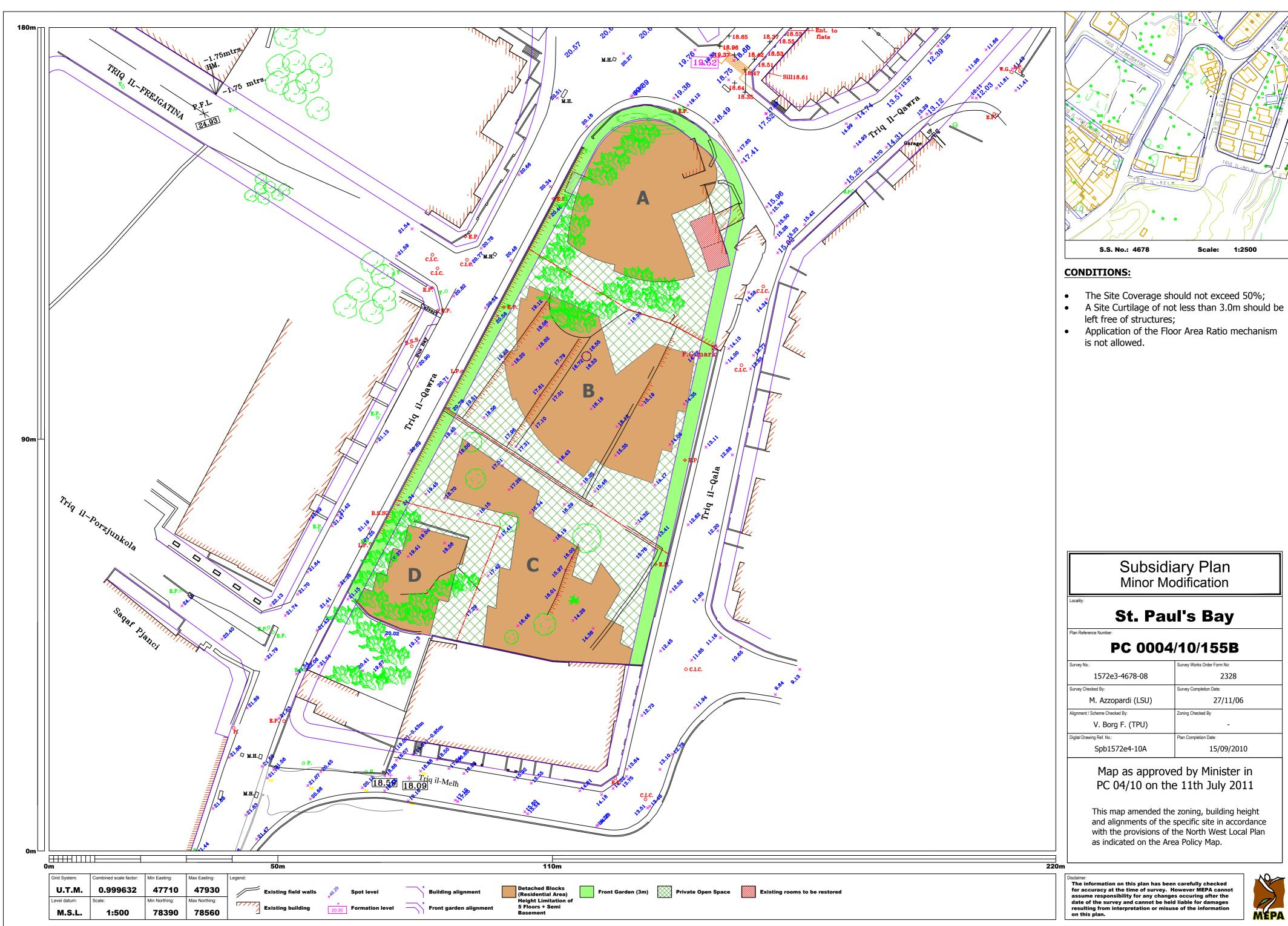
St. Francis Ravelin Floriana PO Box 200, Valletta. Malta Tel: +356 240976 Fax: +356 224846

Site Plan, Scale 1:2500 Printed on: Thursday, May 21, 2009

Not to be used for interpretation or scaling of scheme alignments

architects & clumengineers
Joseph Bondin & E.&A. (Hons.), A.&C.E.

3, Triq in-Nagqax Mosta MST 03 Matta. Tel: 2141 7671 Fax: 2143 0866 Mob: 7949 0777





PC Number: PC 0103/07

Proposal: To extend the extent of already established designation on parts of the site

with respect to building height and zoning conditions.

Location: Site off Triq San Pawl, San Pawl il-Bahar.

Architect: MEPA

Applicant: MEPA

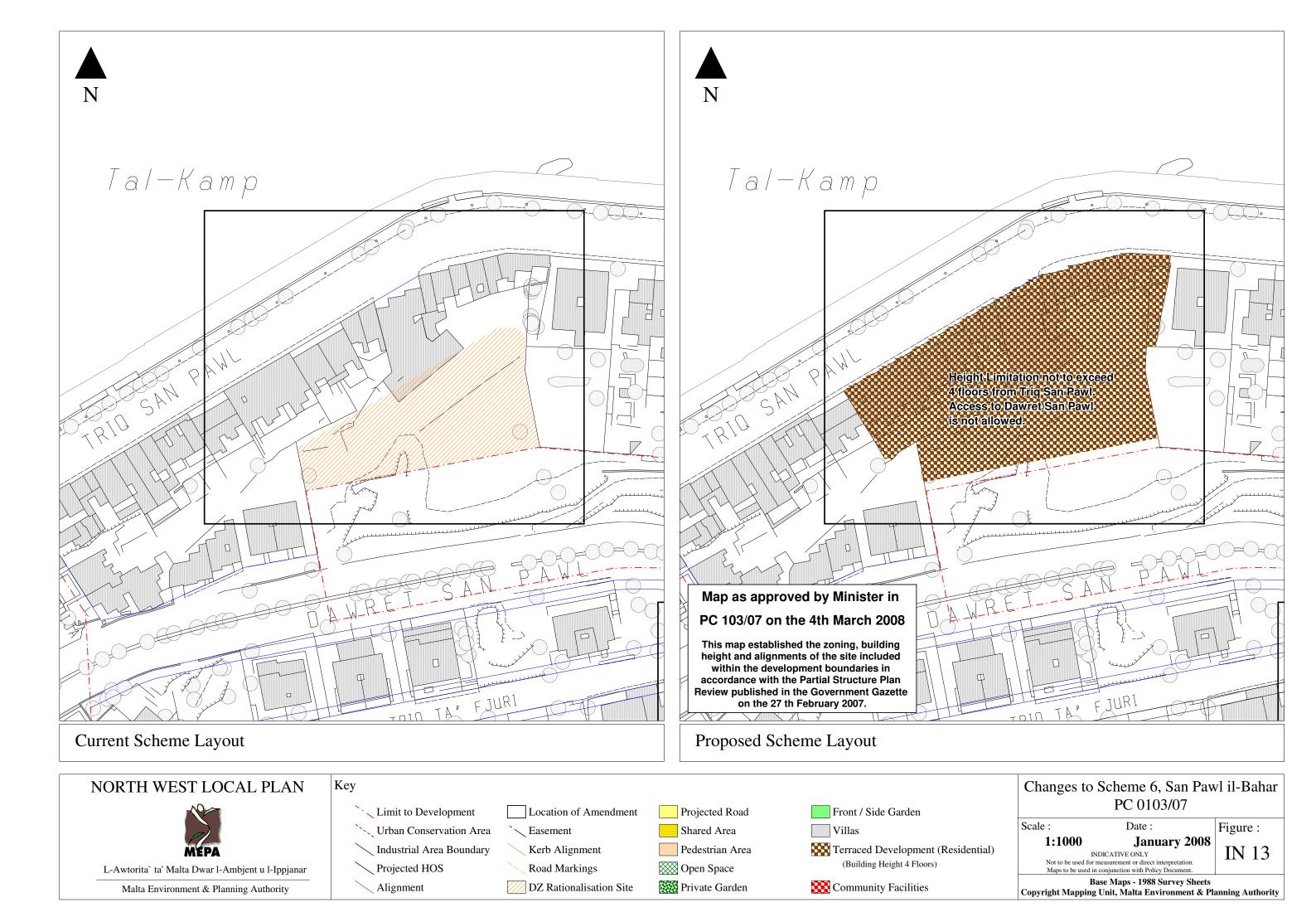
Date of Endorsement: 4th March, 2008.

Conditions:

The proposal on drawing PC 0103/07/1B was **Approved** with the following conditions:

• Building height does not exceed 4 floors from Triq San Pawl

• No form of access to Dawret San Pawl is allowed



PC Number: PC 0096/07

Proposal: To establish (a) road alignment in line with Draft Local Plan,

(b) zoning conditions as Villas (Residential Priority Area),

(c) building height at 2 floors plus 3 courses basement.

Location: Site at Triq ta' Fjuri, San Pawl il-Baħar.

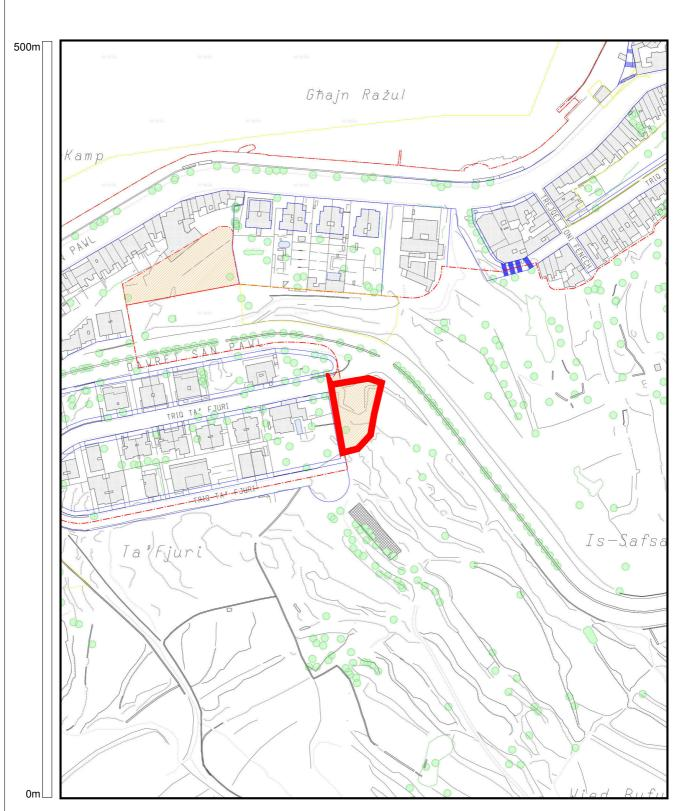
Architect: MEPA
Applicant: MEPA

Date of Endorsement: 5th February, 2013.

CONDITIONS:

Site is zoned as Residential Priority Area (Villas) subject to North West Local Plan Policy NWUS 4 and Development Control Policy Design Guidance policies on Villa development in Tal-Fjuri unless specified below.

- 2 Maximum height limitation is 2 floors + 3 courses basement measured from the highest point of the site frontage and basement not to exceed 2m from the pavement level.
- 3 Site shall not be subject to Floor Area Ratio (FAR) planning considerations.
- 4 Detailed development proposals shall be subject to legal third party rights, including those related to access through or to the site.



Min Easting 44728.97, Min Northing 77907.99, Max Easting 45128.97, Max Northing 78407.99

0m 400m

MEPA - www.mepa.org.mt

St. Francis Ravelin Floriana FRN 1230, Malta

PO Box 200, Marsa MRS 1000, Malta Tel: +356 2290 0000 Fax: +356 2290 2295

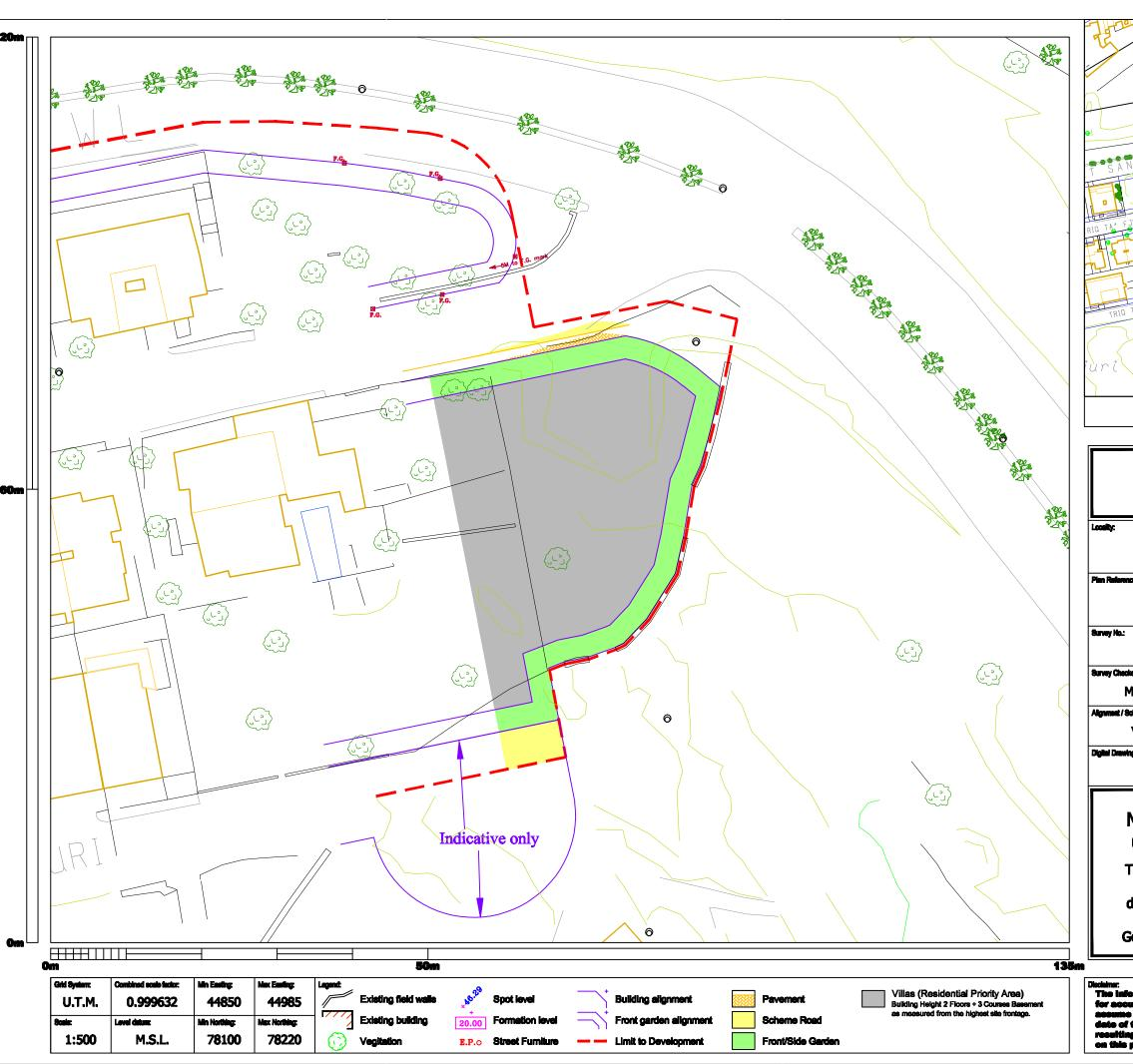
Site Plan, Scale 1:2500

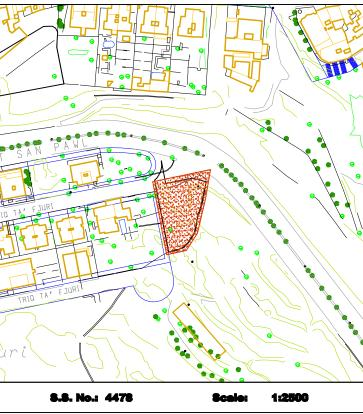
Printed on: Thursday, September 20, 2012

Not to be used for interpretation or scaling of scheme alignments

Copyright © MEPA - Malta Environment & Planning Authority. Not for resale. Strictly for Internal Use Only.







Subsidiary Plan Minor Modification

St. Paul's Bay

PC 0096/07/6b

Survey No.:	Survey Works Order Form No:
856E2/4478/08	856E1/07
Survey Checked By:	Survey Completion Date:
M. Azzopardi (LSU)	30/11/07
Alignment / Scheme Checked By:	Zoning Checked By
V. Borg F. (TPU)	I. Galea (TPU)
Digital Drawing Ref. No.:	Plan Completion Date:
Spb0856E2/08	01/10/08

Map as approved by Minister in PC 096/07 on the 5th February 2013

This map established the zoning, building height and alignments of the site included within the development boundaries in accordance with the Partial Structure Plan Review published in the Government Gazette on the 27 th February 2007.

Disciner:

The information on this plan has been carefully transmit for accuracy at the time of survey. However MEPA care accume responsibility for any changes occuring after the survey and cannot be hold liable for damage

